DONALD E. SUPER

THE BACKGROUND OF POLISH-GERMAN RELATIONS IN CHARTS AND FIGURES

THE ELLNER COMPANY

Publishers

New York

DONALD E. SUPER

Exeter College
Oxford

THE BACKGROUND OF POLISH-GERMAN RELATIONS IN CHARTS AND FIGURES

THE ELLNER COMPANY

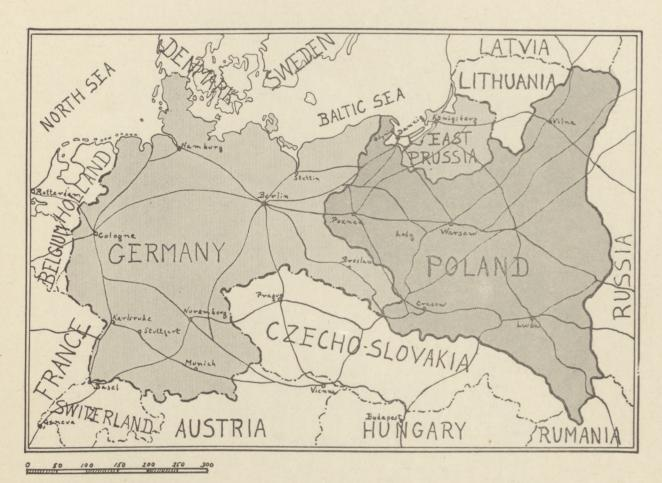
Publishers

New York

COPYRIGHT 1932
By THE ELLNER COMPANY
Reproduction is permitted.





Gabinet Map



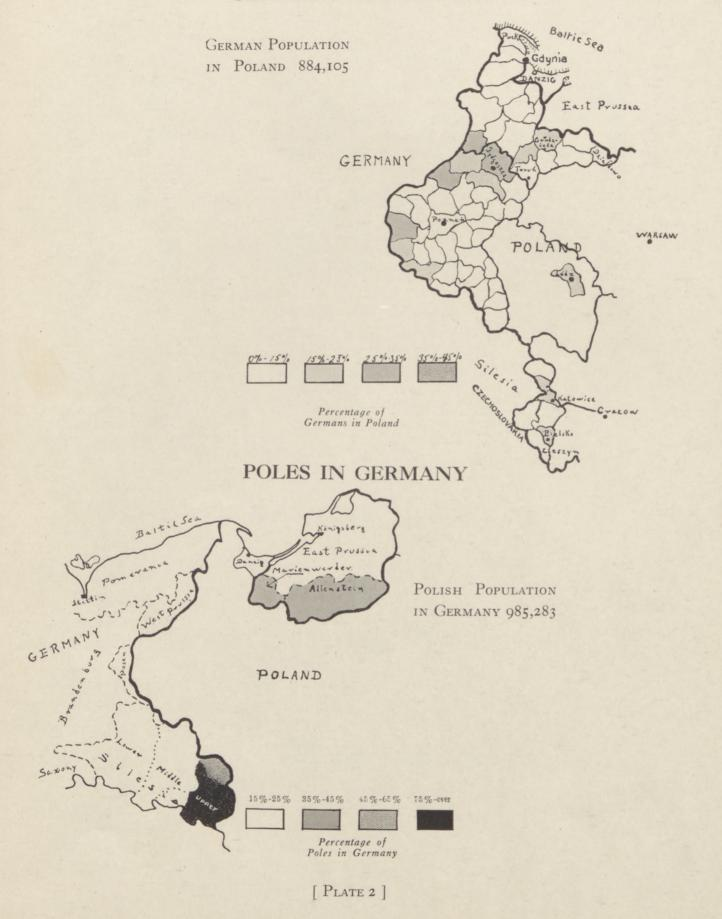
Scale of Miles


POLAND AND GERMANY





GERMANS IN POLAND





GERMAN EDUCATION IN POLAND



Map showing the percentage of German primary schools in Poland's border provinces. Underlined figures show the percentage of German children in each province.

I. PRIMARY

Schools maintained at pub-
lic expense 721
Number of pupils80,323
Private Schools
Number of pupils11,237

II. SECONDARY

High Schools	39
Number of pupils1	0,019
Teachers Colleges	4
Number of pupils	429

GERMAN PARLIAMENTARY REPRESENTATION IN POLAND

Senators					1
Deputies	in	Sejm .			5
Deputies	in	Upper	Silesian	Diet	7




Map showing the percentage of German secondary schools in Poland's border provinces.

POLISH EDUCATION IN GERMANY

I. PRIMARY Public Schools Private Schools 53 GERMANY II. SECONDARY POLAND High Schools NONE NONE Colleges NONE Elementery

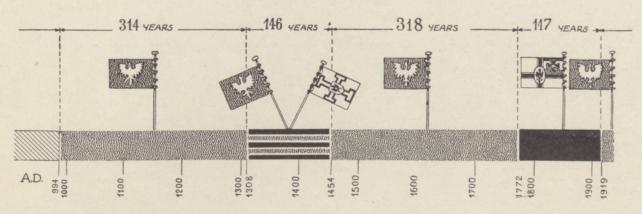
POLISH PARLIAMENTARY REPRESENTATION IN



POLISH POMERANIA

Note: The definition "Polish Corridor" has been invented by the Germans, and widely used to denote the Polish maritime province of Pomorze (Polish Pomerania).

HISTORY OF POMORZE



Inhabited by Slavonic Tribes

YATIKANINIAN MUMANANAN

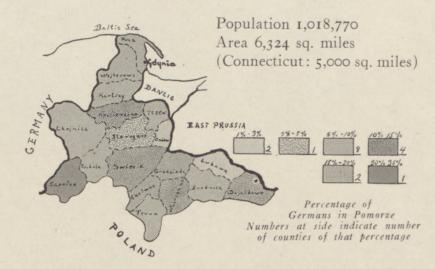
Conquered by Teutonic Knight of the Cross

Formed Part of Poland




Annexed by Germany

POPULATION OF POMORZE

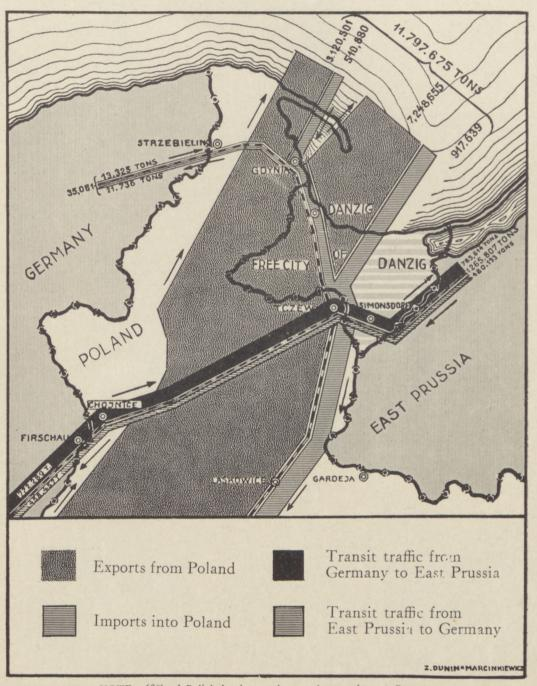


German Official	Total	Germans	Slavs	Percentage of Slavs 56
Figures, 1910	990,145	437,412	552,733	
Polish Official	Total	Germans	Poles	Percentage of Poles 79.1
Figures, 1921	939,254	196,029	859,596	
Estimate, 1928	1,018,770	95,460	923,310	90.6




THE ECONOMIC IMPORTANCE OF POMORZE TO POLAND AND TO GERMANY

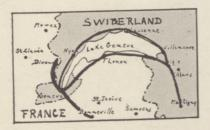
Volume of Polish imports and exports by sea compared with the transit traffic between Germany and East Prussia across Pomorze, 1930.



NOTE: 60% of Polish foreign trade goes by sea through Pomorze.



SOME CORRIDORS IN EUROPE AND AMERICA



A double corridor, satisfactorily settled by agreement between Switzerland and France.



British Columbia, dividing Alaska from the United States.

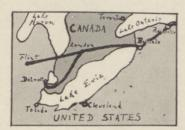


The Panama Canal-Zone, dividing Panama at its capital.

THE BELGIAN CORRIDOR




The mouths of the River Scheldt, giving Antwerp access to the sea.

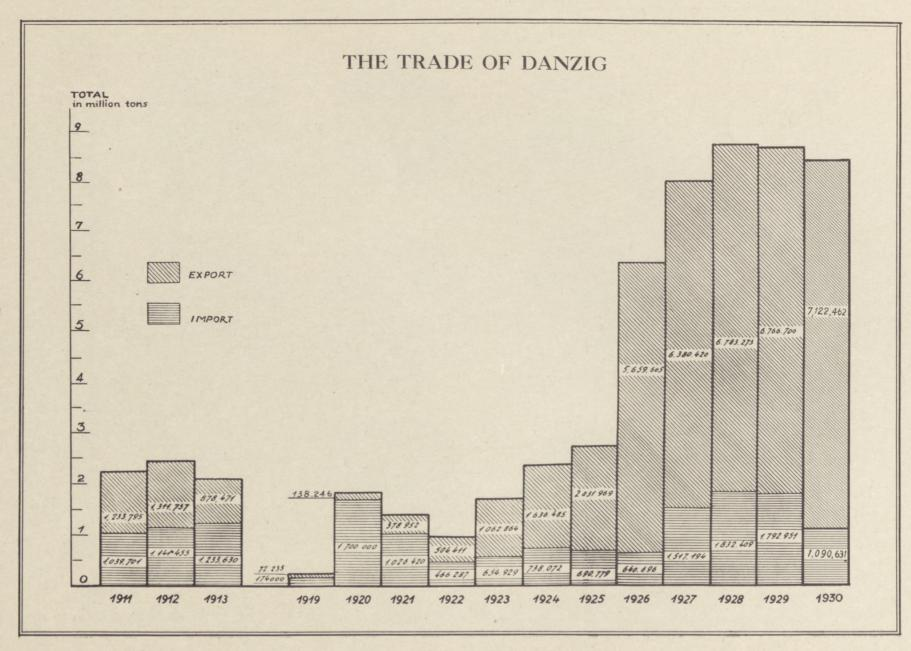



To give Canada its own lake route—a corridor between Detroit and Buffalo.

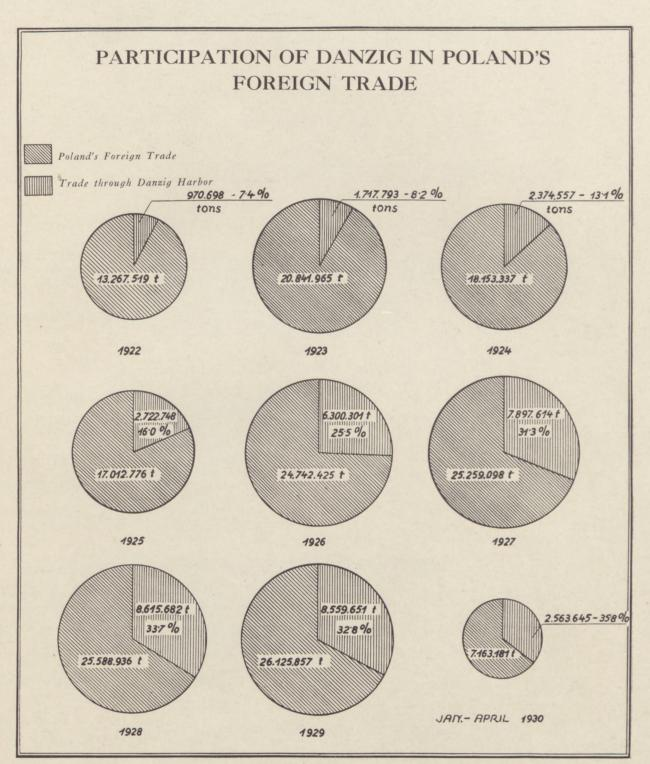


Dividing Halifax from Montreal—a corridor to which the U. S. A. had a disputed claim at the time of settlement.











t = Tons



UPPER SILESIA

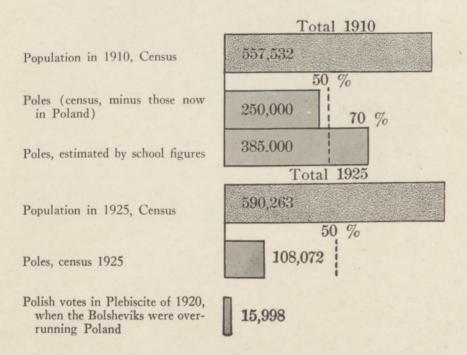
1000 Year A. D. Austrian Prusslan Polish Bohemian [1526. Bohemia autonomous part of Holy Roman Empire (Austria)] THE POLITICAL STATUS OF SILESIA Bohemian for 283 years Austrian for 124 years Polish till 1335 (about 400 yrs.) Prussian for 176 years In spite of the long time that Upper Silesia has been under foreign rule, its Polish inhabitants have kept their national language and characteristics, and still form most of the rural population. THE NATIONALITY OF UPPER SILESIA, GERMAN AND POLISH FIGURES German Census, 1910 1,154,000 Poles in Upper Silesia 665,000 Germans in Upper Silesia THE PLEBISCITE OF 1921 Territory ceded to Poland 3,225 Sq. Km. Polish population of ceded territory, 1910 576,000 66 % German population 258,000 29% Votes for Poland, 1921 287,000 Votes for Germany, 1921 221,000 Territory still German Sq. Km. 7,661 German population of 407,000 46 % above territory, 1910 Polish population 577,000 54 % German votes, 1921 487,000 Polish votes, 1921 198,000 THE POPULATION OF POLISH UPPER SILESIA, 1927 1,007,685 80 % Poles 257,885 20 % Germans

[PLATE 9]

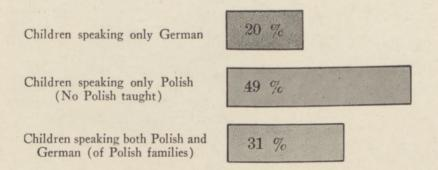


EAST PRUSSIA


ALLENSTEIN AND MARIENWERDER



OFFICIAL SCHOOL STATISTICS, 1924



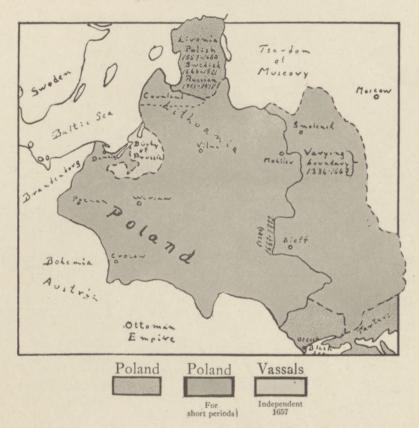
Total of Polish speaking children-80%

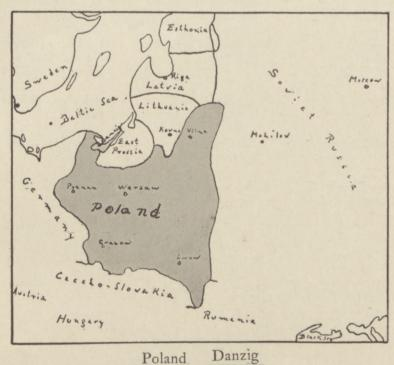


HISTORICAL MAPS OF POLAND

ON THE SAME SCALE

POLAND 1454-1772






POLAND SINCE 1921



BIBLIOGRAPHY

Augur	A Bulwark of Democracy	Appleton & Co. New York—1931
Augur	Eagles Black and White	Appleton & Co. New York—1929
Augur	Germany in Europe	Selwyn & Blount, Ltd. London—1927
Diplomat	Poland, Germany and the Sea	Eyre & Spottiswoode London—1925
Machray, Robert	Poland 1914-1931	Allen & Unwin London—1932
Skrzynski, Alexander	Poland and Peace	G. Allen & Unwin London
Smogorzewski, Casimir	Poland, Germany and the Corridor	Williams & Norgate London—1930
Tomas, Adam	The Polish Corridor and Peace	Institute of International Studies Warsaw—1930
Weinstein J.	Upper Silesia—a Country of Contrasts	Gebethner & Wolff Paris—1932
Polish Library of Facts, No. 1.	Polish-German Relations	New York—1931
Polish Library of Facts, No. 3.	Polish and German Minorities	New York—1932





Biblioteka Główna UMK
300052050599